#### **Supporting Learning Material:**

# **Enhancing Land Supply Strategy**

# Module 1: Land Demand and Usage in Hong Kong

**Civil Engineering and Development Department** 



#### Content

 Land Demand in Hong Kong: Past, Present and Future

2. Land Utilization in Hong Kong

3. Role of Reclamation



# Why do we need more land?

**Population Growth** 

**Economic Development** 


Improving Quality of Life








# Early Development of Hong Kong

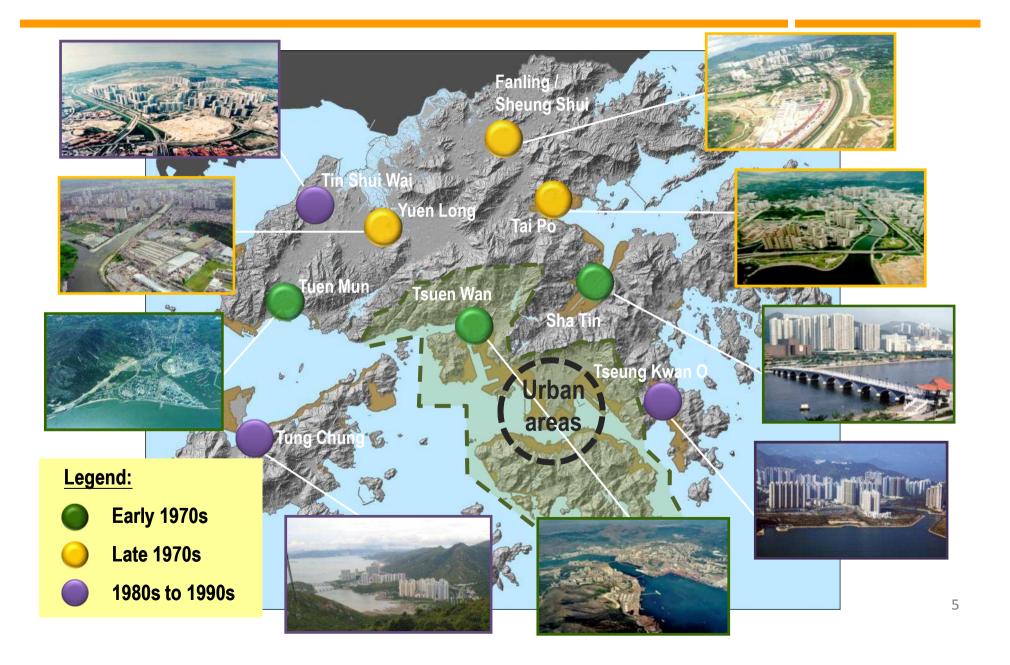


1947

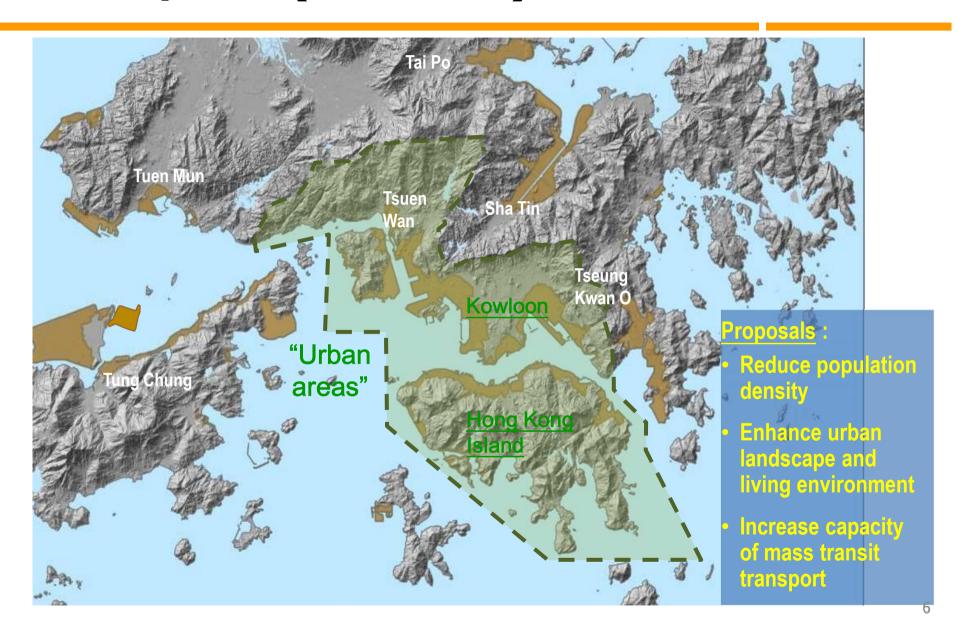
New Town
Development
Programme



# New Town Development (in 1970s)



# Metroplan (in 1990s)



## Further Development Plans and Studies



**Airport Core Programme** 



**Enhancing Land Supply Study** 



**Concept Plan for Lantau** 



**Tung Chung New Town Extension Study** 



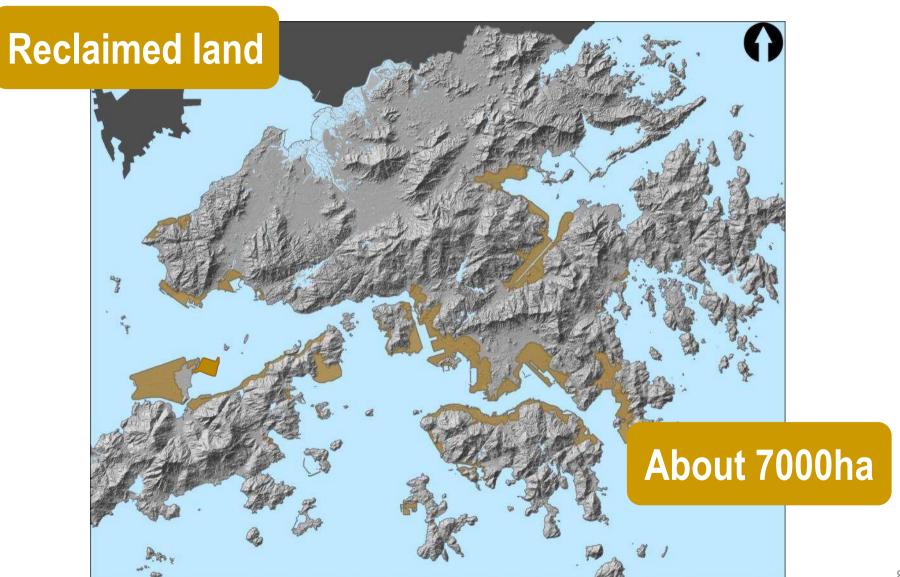
Hong Kong 2030 Study




and more....

North East New Territories New Development Area Plan

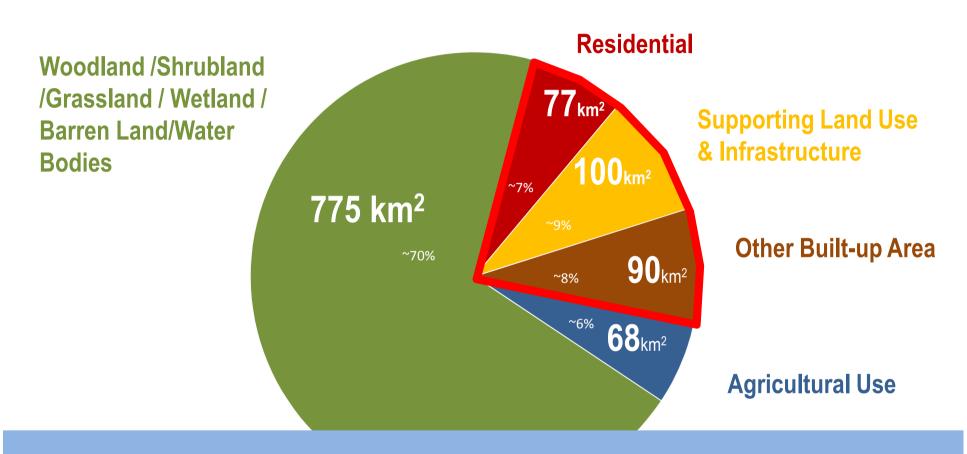
# Reclamation to Supply Land



#### Reclamation to Support Social Development



## Land Usage in Hong Kong (as of 2015)



Total Land Area: 1110 km<sup>2</sup>

Developed Land Area: 268 km<sup>2</sup> (24% of Total Land Area)

## **Developed Area**

> 24% of Total Land Area (approx. 268 km²)



Housing



Infrastructure





11

Social facilities

Commercial uses

#### **Protected Area**

> 64% of Total Land Area (approx. 700 km<sup>2</sup>)



#### Hong Kong – A Densely Populated City

#### Population densities of major cities with a population of over 5 million

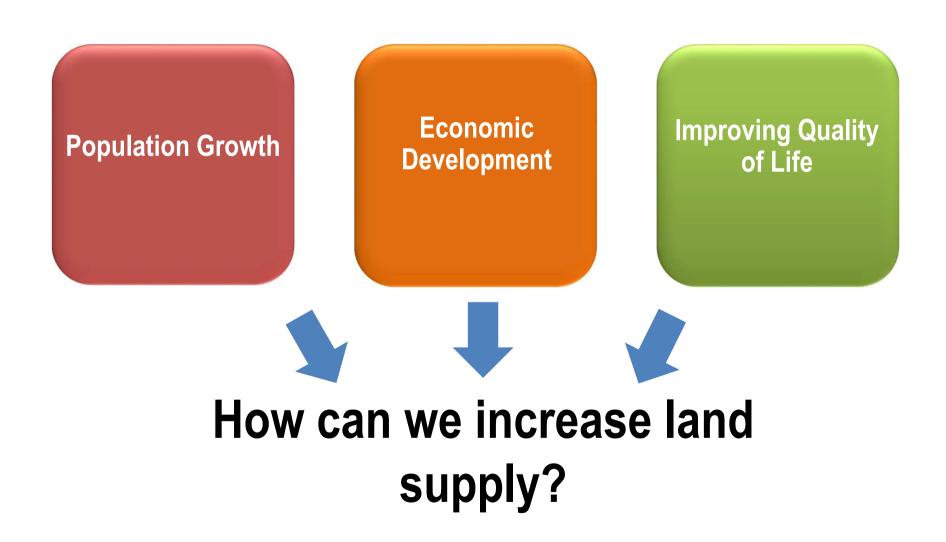
Ranking	City	Persons/ sq km
1	Dhaka, Bangladesh	44,100
2	Mumbai, India	26,000
3	Hong Kong	25,600
•		
16	Singapore	11,100
•	-	
23	Seoul, South Korea	9,100

Population densities of all major cities in **Europe**, **the United States**, **Japan and Mainland** are less than 10,000 persons/ sq km

Source: (http://www.demographia.com/db-worldua.pdf) April 2016 edition



#### Hong Kong's Challenge: Shortage of Land



# End

